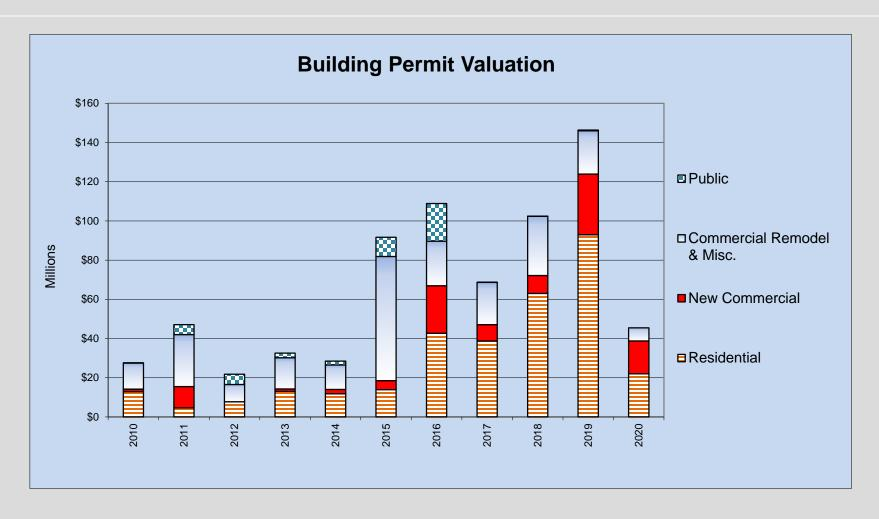




APRIL 2020

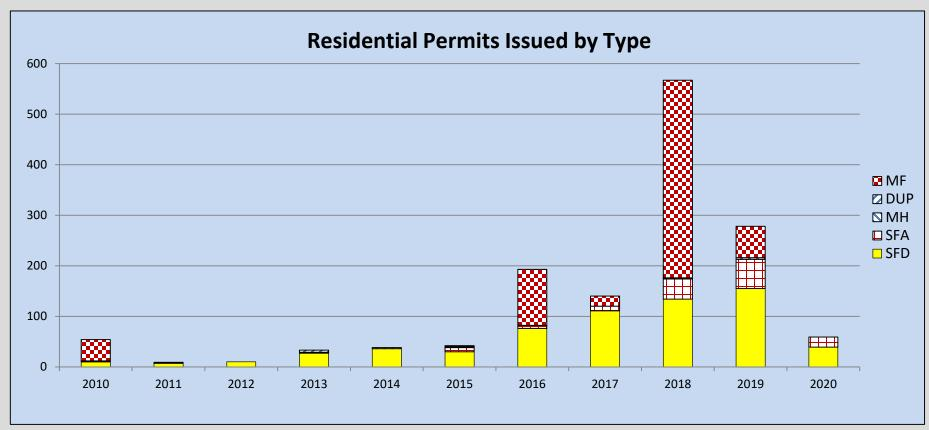
This condensed report provides information regarding new zoning applications and new development applications that may be of interest to the public. For the latest status on all projects, go to http://gis.carson.org/developmentmap for the development status map.

BUILDING PERMIT ACTIVITY REPORT



- Through March 2020
- March 2020 Total Permit Valuation: \$10.3 million
- 2020 YTD total: \$45.5 million

BUILDING PERMIT ACTIVITY REPORT



- 2020 YTD Total: 59 units
- March 2020 Total Housing Unit Permits:
 - 14 Single Family Detached

SFD - Single Family Detached

SFA – Single Family Attached

MH - Manufactured Home

DUP - Duplex

MF – Multi-Family (3+ attached units)

1111 North Saliman Road

A request to amend a Special Use Permit (SUP-10-014) to allow for a 400 square-foot outdoor classroom and a 124 square-foot office addition to serve the existing greenhouse on property zoned Public (P).



2699 Dori Way

A Special Use Permit to allow for detached accessory structures that exceed, in aggregate, 75% of the size of the primary structure on property zoned (MH12).



Silver Oak Drive and Siena Drive

A request for a modification to the Silver Oak Planned Unit Development and associated Development Agreement so as to modify the development standards in the areas identified as Cluster Housing areas "CC," "DD," and "EE," and modifying the boundaries of Cluster Housing areas "DD" to incorporate .94 acres of area originally designated as open space on properties zoned Single Family 12,000 Planned Unit Development.



3410 Butti Way

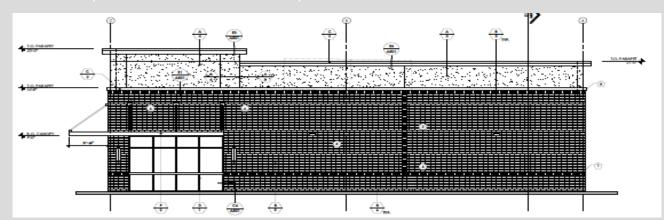
A Zoning Map Amendment to change the zoning from Public Regional (PR) to Multi-Family Apartment (MFA).

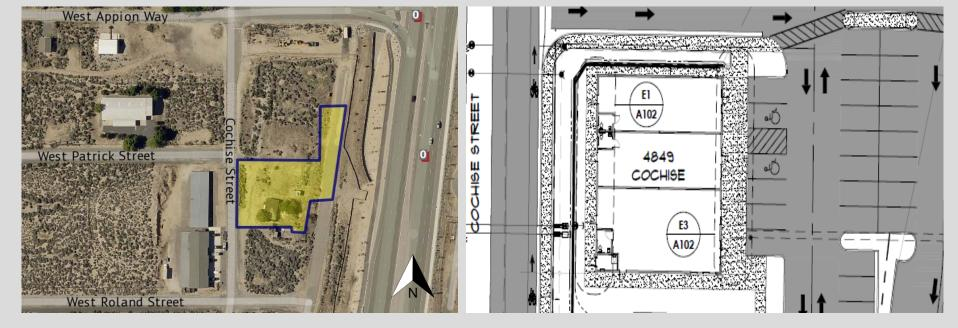


BUILDING PERMIT ISSUED

New Commercial Building Valuation: \$850,000

4849 Cochise Street

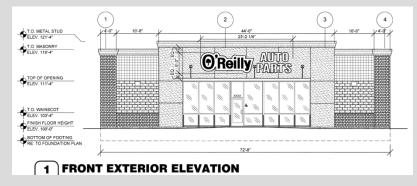




BUILDING PERMIT UNDER REVIEW

2989 Highway 50 East

O'Reilly Auto Parts
New auto parts store
Permit Valuation: \$520,400





BUILDING PERMIT UNDER REVIEW

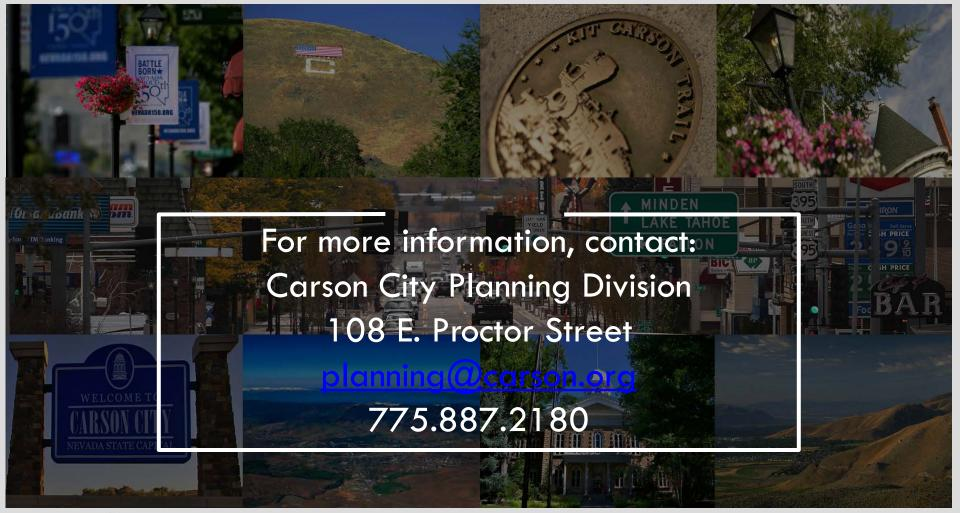
150 East Roland Street

Tentative Subdivision Map and a Special Use Permit to construct a 51-unit condominium development on a 3-acre parcel property zoned Multi-Family Apartment.





Approved by the <u>Planning Commission on August 28, 2019</u>. Approved by the <u>Board of Supervisors on September 19, 2019</u>.





APRIL 2020

Go to http://gis.carson.org/developmentmap
for the status map of current projects